Reconstruction of Bridge MA-14 County Route 6 (Amboy Avenue/West Front Street) over the Matawan Creek

Public Information Center - Keyport, NJ

December 3, 2014







GPI Greenman-Pedersen, Inc.

Engineering and Construction Services

Project Purpose & Need

Improve the structural integrity of Monmouth County Bridge MA-14 over Matawan Creek

- Structurally Deficient requires significant maintenance, rehabilitation or replacement.
- Functionally Obsolete geometric design does not meet current engineering design standards.
- Navigational clearance increase vertical clearance to match Route 35 over Matawan Creek located immediately upstream.



Existing Conditions - Bridge

- Original Bridge Nearing 100 years
- •5 Ton Load Posting
- Continuing Corrosion and Section Loss on Structural Members
- Rehabilitation not feasible;replacement required



Weight Limit 5 Tons



Corrosion



Existing Conditions - Geometrics

- 26' Wide Roadway Section
- No Shoulders
- 5' Sidewalks on Bridge –
 No Approach Sidewalks
- 8' Navigational Vertical Clearance



County Route 6 – Looking East



Looking Upstream



Existing Conditions - Utilities

- Aerial
 - JCP&L Electric
 - Cablevision (Aberdeen Only)
 - Verizon
- Underground/Bridge Mounted
 - Verizon
 - NJ Natural Gas
 - Water
 - Sewer
 - Cablevision



Verizon Conduits



Water / Sewer



Design Parameters

- AASHTO American
 Association of State
 Highway and
 Transportation Officials
- NJDOT
- Roadway Classification / Traffic Volumes determine design speed and bridge width.



Aerial

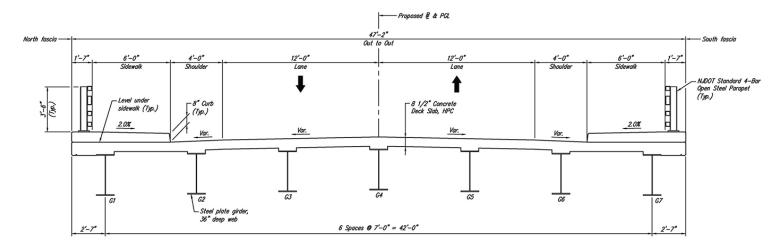


County Route 6 - Looking West



Proposed Bridge - Geometrics

- Replace Bridge MA-14 on a similar alignment
- Provide 12' Vertical clearance at Mean High Water

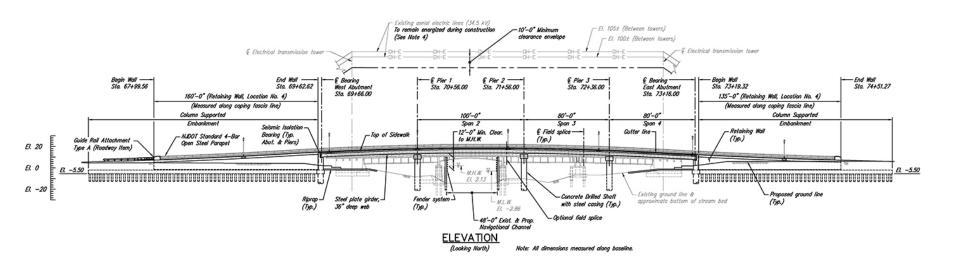


Bridge Cross Section



Proposed Bridge – Span Length and Type

- Four Spans
- 350' in Length
- Painted Steel Girders
- Drilled Shaft Piers





Proposed Bridge Superstructure Design

- Steel Girders (painted)
- ReinforcedConcrete Deck
- Steel Open Railings
- Architectural Pedestrian Lighting





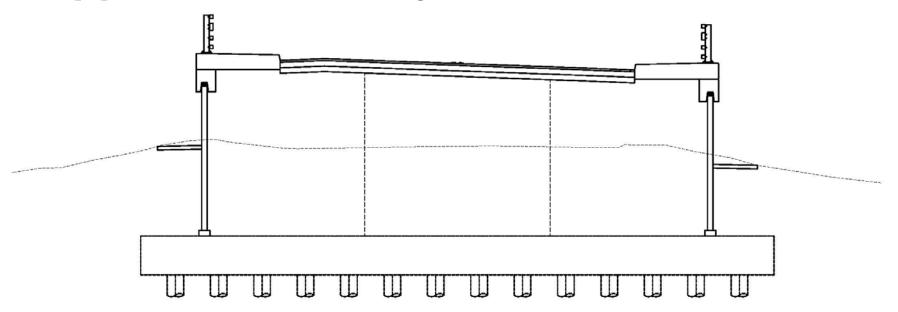
Proposed Bridge Substructure Design

- Drilled Shafts
- Reinforced Concrete Pier Caps
- Reinforced Concrete Abutments





Proposed Bridge – Retaining Walls / Approach Roadway

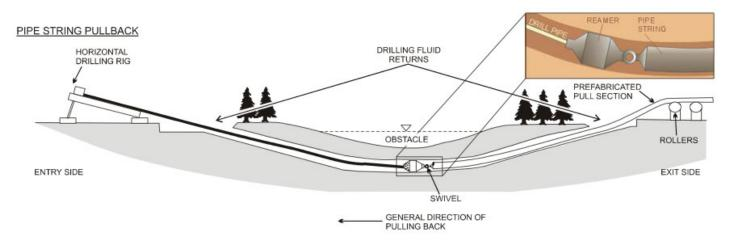


- Column Supported Embankment
- Reinforced Concrete Abutments
- Precast Concrete Retaining Walls



Proposed Utility Relocations

- Directionally Drilled under Matawan Creek
 - Verizon / NJNG / Water & Sewer



- Bridge Mounted Electrical Conduits
- Aerial Relocations



Environmental Permits

- NJDEP Combined Coastal
- US Armey Corps of Engineers
- United States Coast Guard Bridge Permit
- Freehold Conservation
 District SESC
- NJDEP Tidelands
- National Marine Fisheries



Wetlands



Winter Flounder



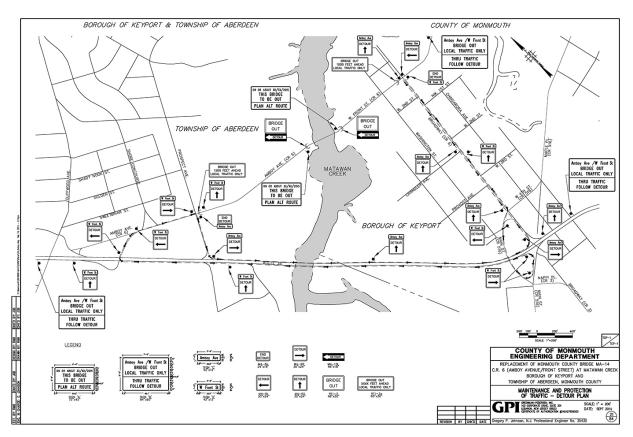
Permit / Environmental Conditions

- Timing Restrictions for In-Water Work
 - Winter Flounder (Jan 1 through May 31)
 - Anadromous Fisheries Resources (March 1 through June 30)
- Coastal Wetlands Mitigation
- Disposal of Contaminated Material



Maintenance & Protection of Traffic

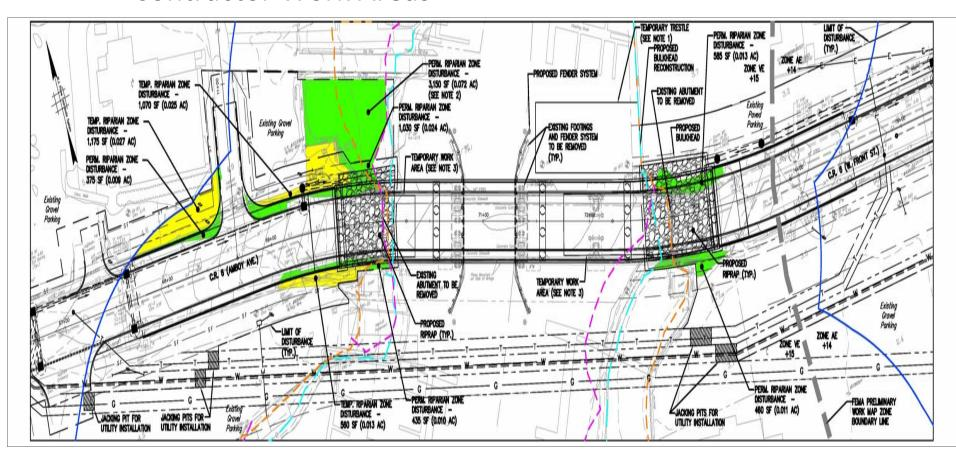
- Bridge Closed Vehicular Traffic Detoured
- Pedestrian Traffic Shuttled





Construction – Access Areas

- Construction Easements
- Contractor Work Areas






Construction – Drilled Shafts







Construction – Approach Roadway



T-Wall Construction



Column Supported Embankment



Project Schedule

- Bid Date: Summer 2015
- Construction Start: Fall 2015
- Anticipated Bridge Closure (Vehicular Traffic): May 2016 – July 2017
- Estimated Construction Completion: Summer 2017



Thank you. Questions?







GPI Greenman-Pedersen, Inc.

Engineering and Construction Services